

Erosion Control Through the Application of Gypsum

Summer Internship with USDA / NRCS

Andrew Bardone College of the Sequoias June 2016 – August 2016

Advisors Kelli Woods Bradley Pannett Dr. Larry Owens

NRCS Visalia NRCS Visalia College of the Sequoias

Acknowlegements

This project was supported by Hispanic-Serving Institution's Education Program Grant no. 2015-38422- 24058 from the USDA National Institute of Food and Agriculture.

Funding for this project was also provided by the College of Sequoias SURGE program, which is funded by the US Department of Education MSEIP grant #P120A130106.

Special Thanks:

Kelli Woods, Bradley Pannet, Dr. Larry Owens, Joe Williams, Juan Alvarez, Erik Osorno, and Dwayne Goodwin.

Executive Summary

This study focused on issues with erosion in concerns to agricultural production. Depending on soil type and gradient this can be a major factor affecting crop yields for farmers. Erosion is defined as the gradual destruction of something by natural forces (such as water, wind, or ice): the process by which something is worn away. (1)

Project Objective

Three questions were confronted which helped determine the project objective on how to combat against hillside erosion.

- 1. Will the addition of gypsum alter the chemical composition of clay to allow greater water absorption thereby controlling runoff erosion?
- 2. When applying gypsum should the compound be delivered in a saturated form or unsaturated one to produce maximum results?
- 3. Can the addition of a drainage system help reroute problematic water flows as well as conserve water for future use?

Project Approach

To analyze the type of soil conditions we were facing websoilsurvey.nrcs.usda.gov was utilized to determine the soil composition in the specific region we were working in. This database was also used to

determine water percolation rates for the area. Using Trimble surveying equipment GPS based



points were taken intermittently along the perimeter and roadways to create a map of the subject farm. With the same equipment further points were taken continuously every 10 feet within the inner rows of citrus trees to generate a detailed topographical map with Autocad. Four maps were constructed; an area plot plan, topographical, 3-D rendered, and a proposed developmental map. Using these designs we were able to derive the area and slope of the land. With this information, calculations were used to formulate how much water flow was occurring during a given period including average rainfall. These results were used to determine what size irrigation system should be implemented as well as how much gypsum should be applied.

Project Outcome

Once the data was collected we began to analyze each factor we focused on. Using the area determined from the survey and a 25year design storm of 0.75"/day, we were able to determine what size drainage pipe would be necessary for proper flow as well as how much water could be stored annually. This data was also used to calculate the amount of gypsum to be applied and how often, about 1 to 2 tons per acre every one to two years. The amount of gypsum to be used was taken from the Journal of NACAA, "Results indicate that gypsum treatments had significant effect on select soil biological, physical and chemical properties. The concentration of Soil Microbial Biomass, the SMB:TOC (Total Organic Carbon) ratio, and the absorption rate were found significantly influenced by gypsum treatment, especially at the 2 ton per acre treatment level".(2) Once we established the highest precipitation rate we then analyzed the amount of time that rate occurred versus soil percolation ranging from .04 to .20 inches per hour. This data represented what size system would be needed to collect and store runoff water throughout the year.

Conclusion

Upon completing our research and performing the proper calculations our design recommendations are that gypsum should be used on the top portion of the land where we see the greatest slopes. Research shows that gypsum does in fact alter the chemical composition of the soil allowing greater water absorption particularly when working with clay soils. An initial saturated application of gypsum should be applied to

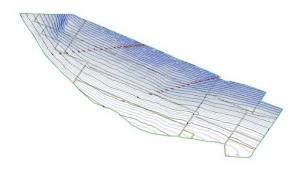


allow for greater absorption followed with a dry application every 1 to 2 years. Areas to be initially

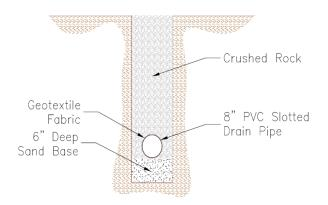
treated should include greater elevation angles (roughly 204 acres) requiring about 408 tons of gypsum at a cost of \$25-\$45 per ton totaling \$10,000 - \$18,000. We also recommend that a drainage be installed to collect the remaining water runoff that is not absorbed by the ground. Based on our calculations the peak amount of runoff which can occur on a single day would produce 6434 gallons per minute. This amount would require a drainage pipe no less than 8 inches in diameter. The potential volume of runoff water conserved could reach amounts in excess of 19 million gallons per year.

Appendices

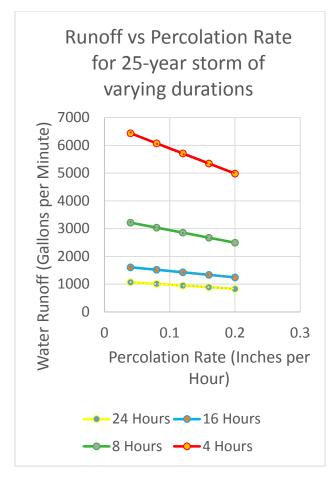
Topographical Map:



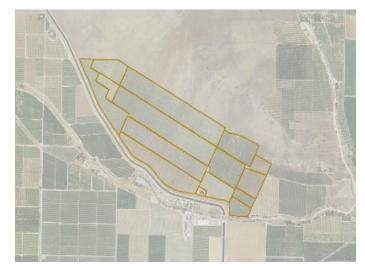
Drainage Cross Section:



Runoff vs Percolation Rate:



Road Map:



References:

¹,"Erosion." *Merriam-Webster.com*. Merriam-Webster, n.d. Web. 29 July 2016. ²,"Evaluation of Soil Applied Gypsum." *nacaa.com/journal*. Journal of the NACAA. Web. 2 August 2016.